THE ANTI-SOCIAL BEHAVIOUR, CRIME AND POLICING ACT 2014

THE BLACKPOOL BOROUGH COUNCIL

BLOOMFIELD WARD

(RESTRICTED ACCESS)

PUBLIC SPACES PROTECTION ORDER 2021

Blackpool Borough Council ("the Council"), in exercise of its powers under section 59 of the Antisocial Behaviour, Crime and Policing Act 2014 ("the Act") and under all other enabling powers being satisfied that all conditions set out in section 59 of the Act have been met hereby makes the following Order:

- 1. This Order applies to the public spaces within the Borough of Blackpool described in the Schedule to this Order and shown marked BLUE on the plans annexed to this Order ("the Restricted Access Areas").
- 2. The Order is required due to the high levels of crime and anti-social behaviour associated with the Restricted Areas prior to the installation of lockable alley gates; and having had a detrimental effect on the quality of life of those living in the locality, was persistent and continuing in nature, and was unreasonable.
- 3. Save for the exemptions in Article 4 below, no person shall use the public right of way over the Restricted Area at any time.
- 4. Nothing in Article 3 above shall apply to the following:
 - a. The owners and occupiers of adjoining premises as described in the Schedule to this Order
 - b. Police, Fire, Rescue Services and NHS personnel in the exercise of their duties:
 - Employees contractors or agents of statutory undertakings requiring access to apparatus (water, gas, electricity and telecommunications providers) in the exercise of their functions; and
 - d. Local Authority officers and their contractors or agents including local Town Centre Bid Officers in the exercise of their functions
- 5. Gates restricting access may be installed, operated and maintained in a Restricted Area by the Council.
- 6. Any person using the gates referred to in Article 5 to gain access to or from a Restricted Area shall ensure that the gates are closed and locked immediately after use. Failure to do so would amount to a breach of this order.

- 7. The Council is responsible for maintenance of the gates. The responsible department for maintenance can be contacted on 01253 477477 or issues reported on line Report An Alley Gate Fault (blackpool.gov.uk)
- 8. Any person without reasonable excuse fails to comply with the requirements of this Order commits an offence and shall be liable on summary conviction to a fine not exceeding Level 3 on the standard scale.
- 9. This Order may be cited as the Blackpool Borough Council, Bloomfield Ward (Restricted Access) Public Space Protection Order 2021 and applies to the public places described in the Schedule to this Order and shown on the Plans attached to the Order ("the Restricted Access Areas")
- 10. This Order shall come into force on2021 and shall have effect and remain in force for a period of three years from that date, unless extended pursuant to section 60 of the Act.
- 11. If any interested person desires to question the validity of this Order on the grounds that the Council had no powers to make it or that any requirement of the Act has not been complied with in relation to this Order, he or she may apply to the High Court within six weeks of this Order being made.

Dated this day of 2021

The COMMON SEAL of

Blackpool Borough Council

Was affixed hereto in the presence of:-

Authorised signatory

SCHEDULE

HIGHFIELD WARD

Schedule Plan	Location	Description
Reference Number		•
1.	63-67 Alexandra Road 222-240 Lytham Road	Alexandra Road
2.	2-28 Amberbanks Grove 3-9 Bloomfield Road	Amberbanks Grove
3.	1-27 Anderson Street 6-10 Freckleton Street 2-28 Orme Street 45 Woolman Road 53-55 Woolman Road	Anderson Street
4.	54-58 Ashton Road	Ashton Road
5.	6-18 Bloomfield Road 14-22 Hyde Road 1-5 John Street 3-15 Moon Avenue	Back Bloomfield Road
6.	Auto Gas 20, Back Henry Street Car Valerters 10, Back Henry Street 2-34 Henry Street	Back Henry Street
7.	1-9 Shannon Street 15-41 York Street	Back Shannon Street
8.	3-33 Bagot Street 16-30 St Bedes Avenue	Bagot Street 1
9.	2-34 Bagot Street The Factory, Bagot Street 2-14 Miller Street 8-14 St Bedes Avenue 13-27 Shaw Road Church, Shaw Road 35-45 Shaw Road 237-239 Lytham Road	Bagot Street

10.	10-40 Bairstow Street	Bairstow Street
	24-26 Dale Street	
	15-21 Yorkshire Street	
	25-51 Yorkshire Street	
11.	2-90 Belmont Avenue	Belmont Avenue
	142-152 Central Drive	
	1-89 Ribble Road	
12.	41-53 Bloomfield Road	Bloomfield Road
	3 Maudland Road	
	1-31 Saville Road	
	1-37 St Heliers Road	
13.	19-35 Caroline Street	Caroline Street
14.	183-203 Central Drive	Chadwick Street
	88-104 Erdington Road	
	2-4 Salthouse Avenue	
15.	4-14 Clarendon Road	Clarendon Road
	110-122 Lytham Road	
16.	6 Clinton Avenue	Clinton Avenue 2
	139-141 Park Road	
17.	1-85 Clinton Avenue	Clinton Avenue
	97-107 Ribble Road	
	2-92 Woolman Road	
18.	33-41 Chapel Street	Coop Street
	2-10 Coop Street	
19.	4-56 Crystal Road	Crystal Road
	5-59 St Chads Road	
	161-175 Lytham Road	
20.	7-11 Bairstow Street	Dale Street
	70 Foxhall Road	
	19-21 Dale Street	
	2 Princess Street	
21.	47-69 Erdington Road	Erdington Road 1
	2 Chadwick Street	
	70-76 Kent Road	
	27 Princess Street	
22.	147-175 Central Drive	Erdington Road
	4 Chadwick Street	
	58-82 Erdington Road	

	1	
	29 Princess Street	
	35 Princess Street	
23.	52-64 Ashton Road	Freckleton Street
	5-63 Freckleton Street	
	2-60 Harrison Street	
24.	9-55 Haig Road	Haig Road
	12-56 Shaw Road	
	4-6 Royle Street	
25.	Rear 1-3 Henry Street	Henry Street
	3-37 Henry Street	
	Builders Yard, Henry Street	
	339-389 Central Drive	
	1-3 Field Street	
26.	66-92 Ashton Road	Jameson Street
20.	1-29 Jameson Street	Jameson Street
	2 23 Jameson Street	
27.	30 Kent Road	Kent Road 1
	14-24 Louise Street	
	1-3 Erdington Road	
28.	2-16 Kent Road	Kent Road 2
	43-67 Central Drive	
	53-59 Chapel Street	
	22 Bethesda Road	
30	Club Kont Dood	Kent Road 3
29.	Club, Kent Road 13-33 Kent Road	Kent Road 3
	6-12 Louise Street	
	6-12 Louise Street	
30.	5-41 Erdington Road	Kent Road
	32-68 Kent Road	
	50 Princess Street	
31.	Loco Club, Rear of Ribble	Livingstone Road 1
	Road	3
	33-41 Livingstone Road	
22	1 20 Longdolo Dood	Lonsdale Road 2
32.	1-39 Lonsdale Road	Lonsdale Koad 2
33.	2-42 Lonsdale Road	Lonsdale Road
	58-72 Lytham Road	
34.	97-145 Central Drive	Louise Street
	22-56 Erdington Road	
	15-17 Louise Street	
	52 Princess Street	
	•	•

35.	2-32 Lowrey Terrace	Lowrey Terrace 1
33.	168-170 Lytham Road	Lowicy Tellace 1
	Unit 4, Rear Lowrey Terrace	
	one s, near Lowrey Terrace	
36.	1 Elland Place	Lowrey Terrace
	1-29 Lowrey Terrace	
	168-188 Lytham Road	
	1-2 Ruskin Avenue	
	4 West View Avenue	
	Unit 4, Rear Lowrey Terrace	
37.	208-214 Central Drive	Montrose Avenue
	15-25 Harrison Street	
	1-51 Montrose Avenue	
	2-50 Rydal Avenue	
38.	16 Moon Avenue	Moon Road
	5-13 Hyde Road	
	30-36 Clarendon Road	
39.	7-9 Nelson Road	Nelson Road
	6-28 Barton Avenue	
	3-19 Trafalgar Road	
40.	2-28 Jameson Street	Orme Street
	1-31 Orme Street	
	57-59 Woolman Road	
41.	3-13 Palatine Road	Palatine Road 3
	114-126 Central Drive	
42.	13-43 Bairstow Street	Princess Street
	28-32 Dale Avenue	
	4-36 Princess Street	
43.	2-26 Ribble Road	Ribble Road 1
	130-136 Central Drive	
	41-45 Livingstone Road	
44.	30-88 Ribble Road	Ribble Road
	21-71 Palatine Road	
	28-44 Livingstone Road	
45.	2-50 Ashton Road	Rydal Avenue
	2-12 Grasmere Road	
	3-49 Rydal Avenue	
46.	Hall, Salthouse Avenue	Salthouse Avenue
	7-35 Salthouse Avenue	
	211-255 Central Drive	
	Carpet Shop, Rigby Road	

	100 Rigby Road	
47.	61-79 Saville Road 75-101 St Heliers Road	Saville Road 1
48.	83-149 Saville Road 103-149 St Heliers Road 142-154 Waterloo Road	Saville Road 2
49.	55-67 Bloomfield Road 403-433 Central Drive 5-11 Maudland Road 2-30 Saville Road	Saville Road 3
50.	31-37 Bloomfield Road 2-46 Seymour Road 2-36 St Heliers Road	Seymour Road
51.	3-19 St Bedes Avenue 20-20 Waterloo Road 34-44 Waterloo Road	St Bedes Avenue
52.	40-72 St Heliers Road 8 Baron Road 52-56 Seymour Road	St Heliers Road 1
53.	6 Baron Road 2-4 Maudland Road 35-59 Saville Road 41-73 St Heliers Road	St Heliers Road
54.	2-38 Sutton Place 1-39 Woolman Road 14-26 Anderson Street 5-7 Pennine Close 91-93 Ribble Road	Sutton Place
55.	2-18 Trafalgar Road 47-57 Lytham Road	Trafalgar Road
56.	23-43 Tyldesley Road 4-6 Rigby Road 207-229 Promenade	Tyldesley Road 2
57.	2-24 Wolsley Road 4-18 Castlegate	Ward Street
58.	1-4 West View Avenue 1-5 Elland Place	West View Avenue
59.	102-142 St Heliers Road	Westbourne Avenue

	2-21 Westbourne Avenue 130-140 Waterloo Road	
60.	32-44 Woodfield Road 1-3 Woodfield Avenue	Woodfield Road 1
61.	2-26 Woodfield Road 1-19 Wellington Road	Woodfield Road 2
62.	1-51 Woodfield Road 2-56 St Chads Road 26-30 Bolton Street	Woodfield Road
63.	16-26 York Street	York Street

Location of gates marked in red in attached plan.

Alexandra Road Scheme

Ward: Bloomfield

Scheme Name: Alexandra Road

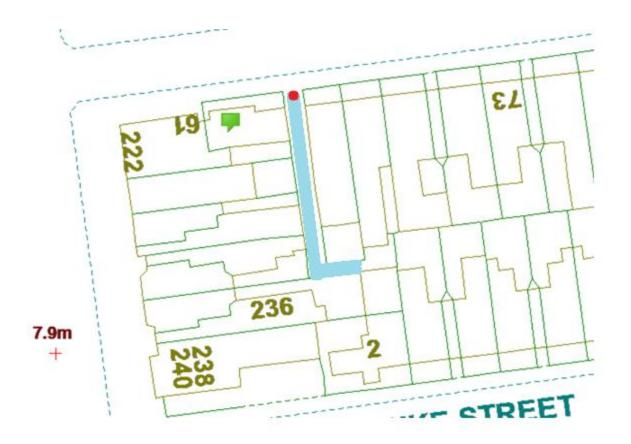
Addresses contained within the PSPO:-

63-67 Alexandra Road

222-240 Lytham Road

Alternative routes for public access are via Alexandra Road and Lytham Road.

Following the consultation in December 2020 no comments or objections were received regarding the Alley Gate scheme known as Alexandra Road.



Amberbanks Grove Scheme

Ward: Bloomfield

Scheme Name: Amberbanks Grove

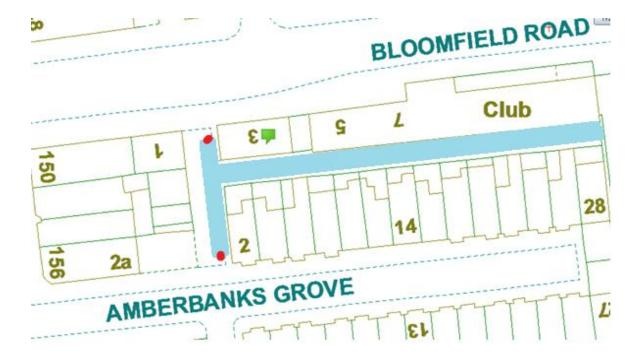
Addresses contained within the PSPO:-

2-28 Amberbanks Grove

3-9 Bloomfield Road

Alternative routes for public access are via Amberbanks Grove and Bloomfield Road.

Following the consultation in December 2020 no comments or objections were received regarding the Alley Gate scheme known as Amberbanks Grove.



Anderson Street Scheme

Ward: Bloomfield

Scheme Name: Anderson Street

Addresses contained within the PSPO:-

1-27 Anderson Street

6-10 Freckleton Street

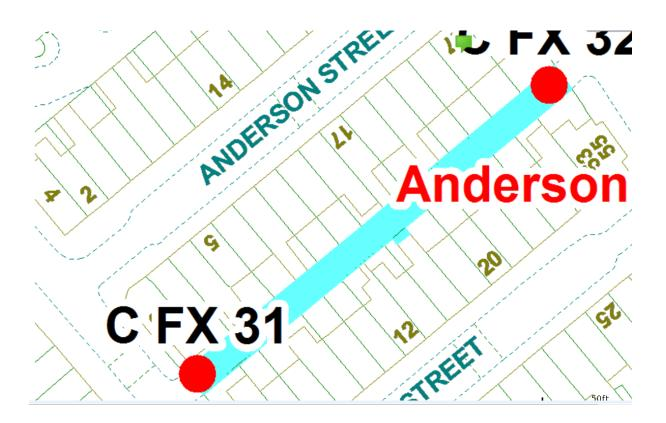
2-28 Orme Street

45 Woolman Road

53-55 Woolman Road

Alternative routes for public access are via Anderson Street, Freckleton Street, Orme Street and Woolman Road.

Following the consultation in December 2020 no comments or objections were received regarding the Alley Gate scheme known as Anderson Street.



Ashton Road Scheme

Ward: Bloomfield

Scheme Name: Ashton Road

Addresses contained within the PSPO:-

54-58 Ashton Road

There are no alternative routes for public access.

Following the consultation in December 2020 no comments or objections were received regarding the Alley Gate scheme known as Ashton Road.



Back Bloomfield Road Scheme

Ward: Bloomfield

Scheme Name: Back Bloomfield Road
Addresses contained within the PSPO:-

6-18 Bloomfield Road

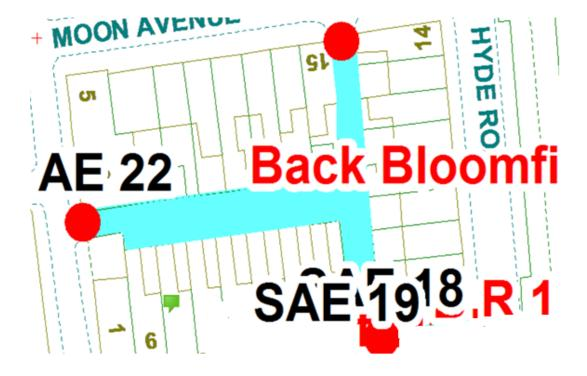
14-22 Hyde Road

1-5 John Street

3-15 Moon Avenue

Alternative routes for public access are via Bloomfield Road, Hyde Road, John Street and Moon Avenue.

Following the consultation in December 2020 no comments or objections were received regarding the Alley Gate scheme known as Back Bloomfield Road.



Back Henry Street Scheme

Ward: Bloomfield

Scheme Name: Back Henry Street

Addresses contained within the PSPO:-

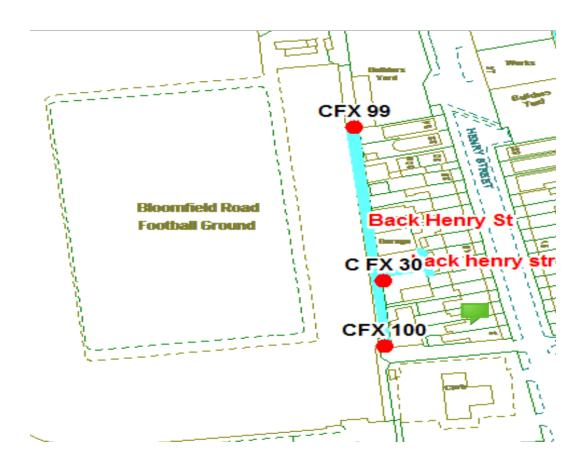
Auto Gas 20, Back Henry Street

Car Valerters 10, Back Henry Street

2-34 Henry Street

There are no alternative routes for public access.

Following the consultation in December 2020 no comments or objections were received regarding the Alley Gate scheme known as Back Henry Street.



Back Shannon Street Scheme

Ward: Bloomfield

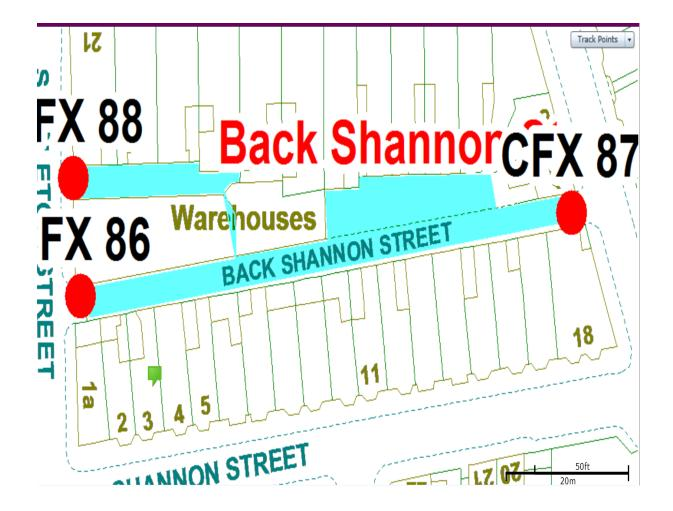
Scheme Name: Back Shannon Street
Addresses contained within the PSPO:-

1-9 Shannon Street

15-41 York Street

Alternative routes for public access are via Shannon Street and York Street.

Following the consultation in December 2020 no comments or objections were received regarding the Alley Gate scheme known as Back Shannon Street.



Bagot Street 1 Scheme

Ward: Bloomfield

Scheme Name: Bagot Street 1

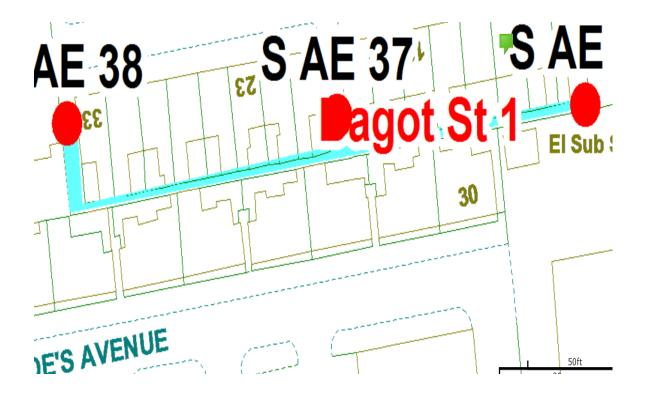
Addresses contained within the PSPO:-

3-33 Bagot Street

16-30 St Bedes Avenue

Alternative routes for public access are via Bagot Street and St Bedes Avenue.

Following the consultation in December 2020 no comments or objections were received regarding the Alley Gate scheme known as Bagot Street 1.



Bagot Street Scheme

Ward: Bloomfield

Scheme Name: Bagot Street

Addresses contained within the PSPO:-

2-34 Bagot Street

The Factory, Bagot Street

2-14 Miller Street

8-14 St Bedes Avenue

13-27 Shaw Road

Church, Shaw Road

35-45 Shaw Road

237-239 Lytham Road

Alternative routes for public access are via Bagot Street, Miller Street, St Bedes Avenue, Lytham Road and Shaw Road.

Following the consultation in December 2020 no comments or objections were received regarding the Alley Gate scheme known as Bagot Street.



Bairstow Street Scheme

Ward: Bloomfield

Scheme Name: Bairstow Street

Addresses contained within the PSPO:-

10-40 Bairstow Street

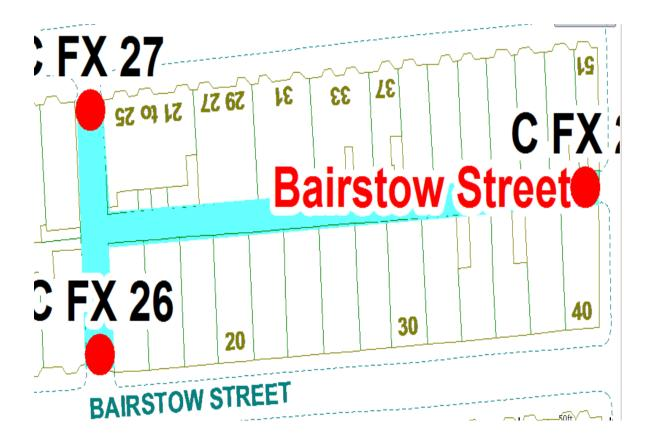
24-26 Dale Street

15-21 Yorkshire Street

25-51 Yorkshire Street

Alternative routes for public access are via Bairstow Street, Dale Street and Yorkshire Street.

Following the consultation in December 2020 no comments or objections were received regarding the Alley Gate scheme known as Bairstow Street.



Belmont Avenue Scheme

Ward: Bloomfield

Scheme Name: Belmont Avenue

Addresses contained within the PSPO:-

2-90 Belmont Avenue

142-152 Central Drive

1-89 Ribble Road

Alternative routes for public access are via Sutton Place, Belmont Avenue, Ribble Road and Central Drive.

Following the consultation in December 2020 no comments or objections were received regarding the Alley Gate scheme known as Belmont Avenue.



Bloomfield Road Scheme

Ward: Bloomfield

Scheme Name: Bloomfield Road

Addresses contained within the PSPO:-

41-53 Bloomfield Road

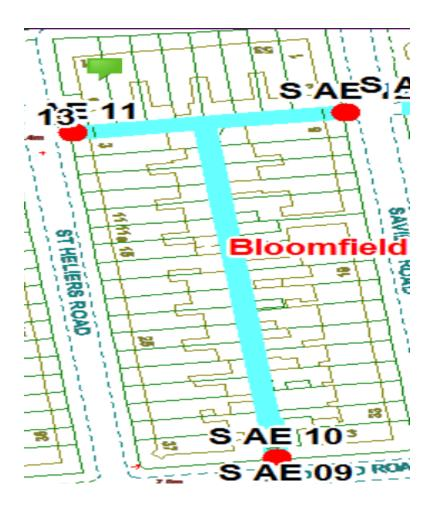
3 Maudland Road

1-31 Saville Road

1-37 St Heliers Road

Alternative routes for public access are via Bloomfield Road, Maudland Road, Saville Road and St Heliers Road.

Following the consultation in December 2020 no comments or objections were received regarding the Alley Gate scheme known as Bloomfield Road.



Caroline Street Scheme

Ward: Bloomfield

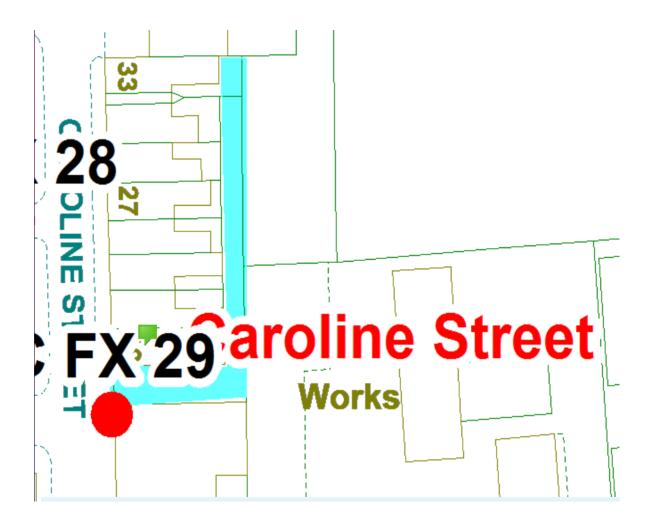
Scheme Name: Caroline Street

Addresses contained within the PSPO:-

19-35 Caroline Street

There are no alternative routes for public access.

Following the consultation in December 2020 no comments or objections were received regarding the Alley Gate scheme known as Caroline Street.



Chadwick Street Scheme

Ward: Bloomfield

Scheme Name: Chadwick Street

Addresses contained within the PSPO:-

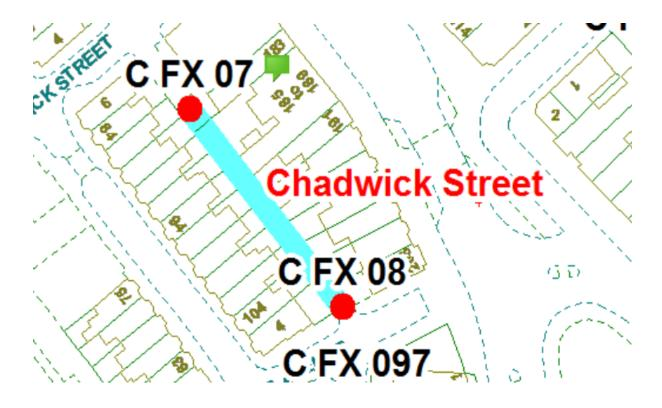
183-203 Central Drive

88-104 Erdington Road

2-4 Salthouse Avenue

Alternative routes for public access are via Central Drive, Erdington Road and Salthouse avenue.

Following the consultation in December 2020 no comments or objections were received regarding the Alley Gate scheme known as Chadwick Street.



Clarendon Road Scheme

Ward: Bloomfield

Scheme Name: Clarendon Road

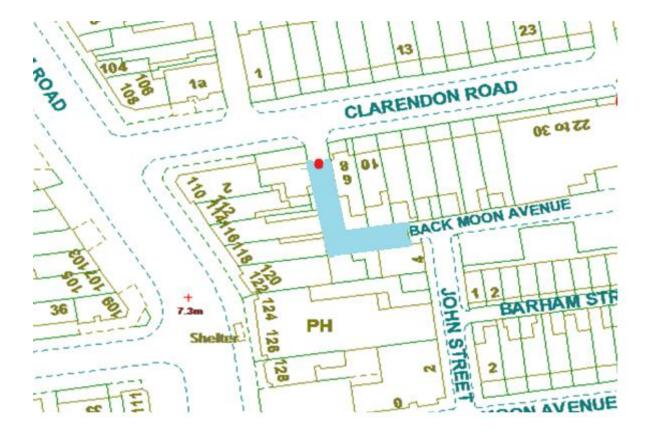
Addresses contained within the PSPO:-

4-14 Clarendon Road

110-122 Lytham Road

Alternative routes for public access are via Clarendon Road, Back Moon Avenue and Lytham Road.

Following the consultation in December 2020 no comments or objections were received regarding the Alley Gate scheme known as Clarendon Road.



Clinton Avenue 2 Scheme

Ward: Bloomfield

Scheme Name: Clinton Avenue 2

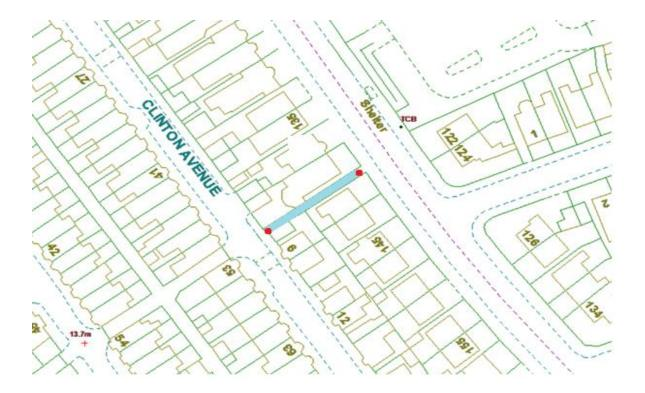
Addresses contained within the PSPO:-

6 Clinton Avenue

139-141 Park Road

Alternative routes for public access are via Clinton Avenue and Park Road.

Following the consultation in December 2020 no comments or objections were received regarding the Alley Gate scheme known as Clinton Avenue 2.



Clinton Avenue Scheme

Ward: Bloomfield

Scheme Name: Clinton Avenue

Addresses contained within the PSPO:-

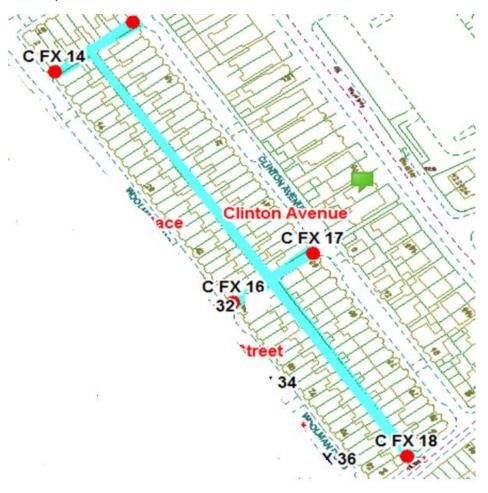
1-85 Clinton Avenue

97-107 Ribble Road

2-92 Woolman Road

Alternative routes for public access are via Clinton Avenue, Ribble Road and Woolman Road.

Following the consultation in December 2020 no comments or objections were received regarding the Alley Gate scheme known as Clinton Avenue.



Coop Street Scheme

Ward: Bloomfield

Scheme Name: Coop Street

Addresses contained within the PSPO:-

33-41 Chapel Street

2-10 Coop Street

There are no alternative routes for public access.

Following the consultation in December 2020 no comments or objections were received regarding the Alley Gate scheme known as Coop Street.



Crystal Road Scheme

Ward: Bloomfield

Scheme Name: Crystal Road

Addresses contained within the PSPO:-

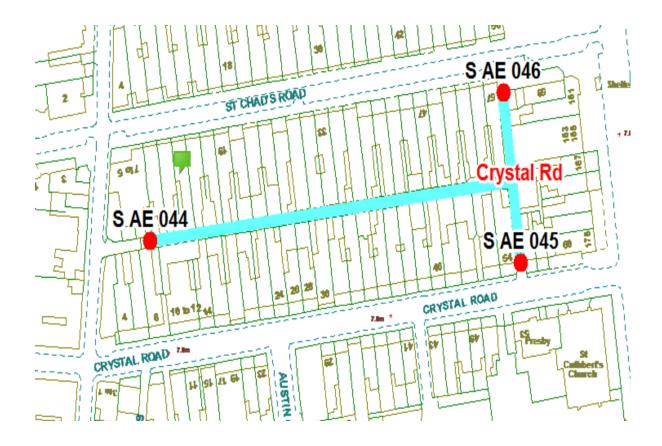
4-56 Crystal Road

5-59 St Chads Road

161-175 Lytham Road

Alternative routes for public access are via Crystal Road, St Chads Road and Lytham Road.

Following the consultation in December 2020 no comments or objections were received regarding the Alley Gate scheme known as Crystal Road.



Dale Street Scheme

Ward: Bloomfield

Scheme Name: Dale Street

Addresses contained within the PSPO:-

7-11 Bairstow Street

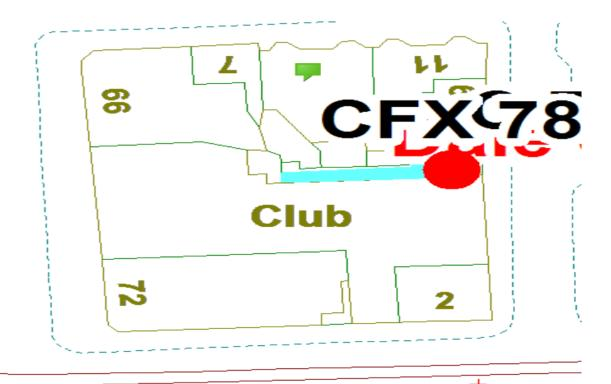
70 Foxhall Road

19-21 Dale Street

2 Princess Street

Alternative routes for public access are via Bairstow Street, Foxhall Road, Dale Street and Princess Street.

Following the consultation in December 2020 no comments or objections were received regarding the Alley Gate scheme known as Dale Street.



Erdington Road 1 Scheme

Ward: Bloomfield

Scheme Name: Erdington Road 1

Addresses contained within the PSPO:-

47-69 Erdington Road

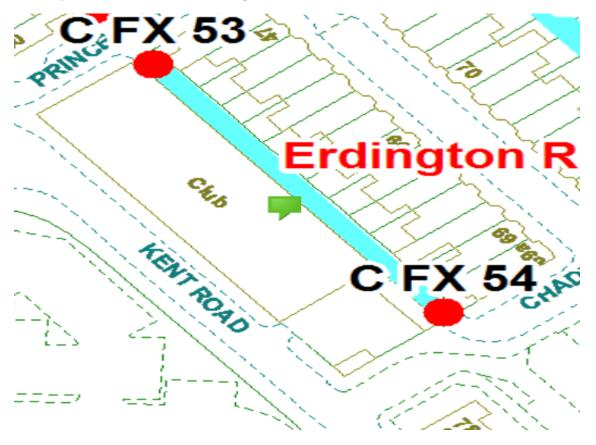
2 Chadwick Street

70-76 Kent Road

27 Princess Street

Alternative routes for public access are via Erdington Road, Chadwick Street, Kent Road and Princess Street.

Following the consultation in December 2020 no comments or objections were received regarding the Alley Gate scheme known as Erdington Road 1.



Erdington Road Scheme

Ward: Bloomfield

Scheme Name: Erdington Road

Addresses contained within the PSPO:-

147-175 Central Drive

4 Chadwick Street

58-82 Erdington Road

29 Princess Street

35 Princess Street

Alternative routes for public access are via Erdington Road, Central Drive, Chadwick Street and Princess Street.

Following the consultation in December 2020 no comments or objections were received regarding the Alley Gate scheme known as Erdington Road.



Freckleton Street Scheme

Ward: Bloomfield

Scheme Name: Freckleton Street

Addresses contained within the PSPO:-

52-64 Ashton Road

5-63 Freckleton Street

2-60 Harrison Street

Alternative routes for public access are via Ashton Road, Freckleton Street and Harrison Street.

Following the consultation in December 2020 no comments or objections were received regarding the Alley Gate scheme known as Freckleton Street.



Haig Road Scheme

Ward: Bloomfield

Scheme Name: Haig Road

Addresses contained within the PSPO:-

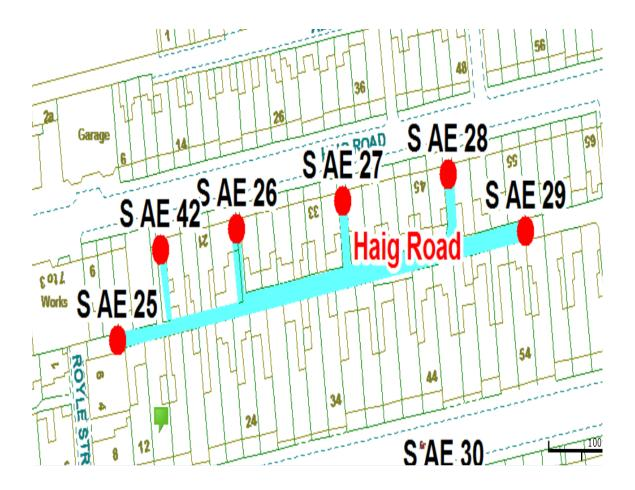
9-55 Haig Road

12-56 Shaw Road

4-6 Royle Street

Alternative routes for public access are via Haig Road, Shaw Road and Royle Street.

Following the consultation in December 2020 no comments or objections were received regarding the Alley Gate scheme known as Haig Road.



Henry Street Scheme

Ward: Bloomfield

Scheme Name: Henry Street

Addresses contained within the PSPO:-

Rear 1-3 Henry Street

3-37 Henry Street

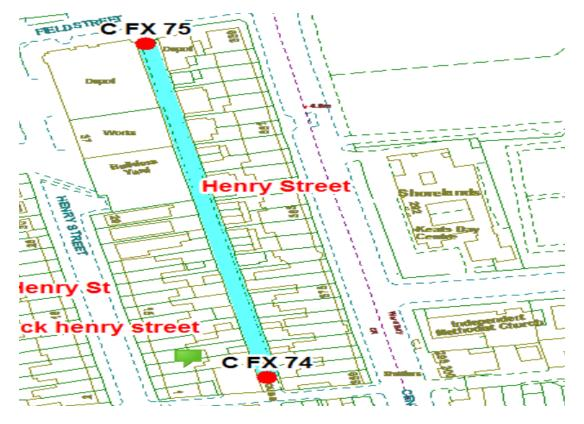
Builders Yard, Henry Street

339-389 Central Drive

1-3 Field Street

Alternative routes for public access are via Henry Street, Central Drive and Field Street.

Following the consultation in December 2020 no comments or objections were received regarding the Alley Gate scheme known as Henry Street.



Jameson Street Scheme

Ward: Bloomfield

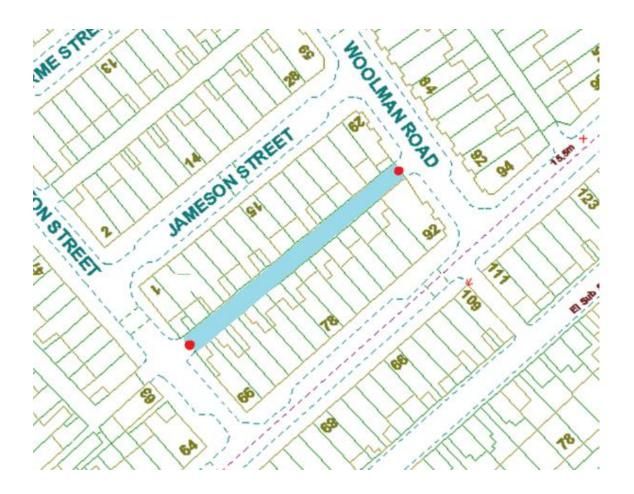
Scheme Name: Jameson Street

Addresses contained within the PSPO:-

66-92 Ashton Road

1-29 Jameson Street

Following the consultation in December 2020 no comments or objections were received regarding the Alley Gate scheme known as Jameson Street.



Kent Road 1 Scheme

Ward: Bloomfield

Scheme Name: Kent Road 1

Addresses contained within the PSPO:-

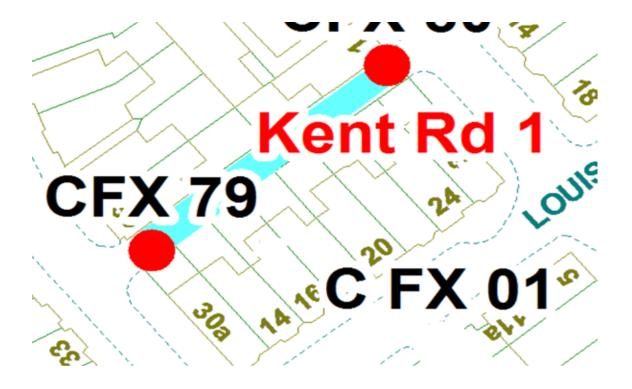
30 Kent Road

14-24 Louise Street

1-3 Erdington Road

Alternative routes for public access are via Kent Road, Louise Street and Erdington Road.

Following the consultation in December 2020 no comments or objections were received regarding the Alley Gate scheme known as Kent Road 1.



Kent Road 2 Scheme

Ward: Bloomfield

Scheme Name: Kent Road 2

Addresses contained within the PSPO:-

2-16 Kent Road

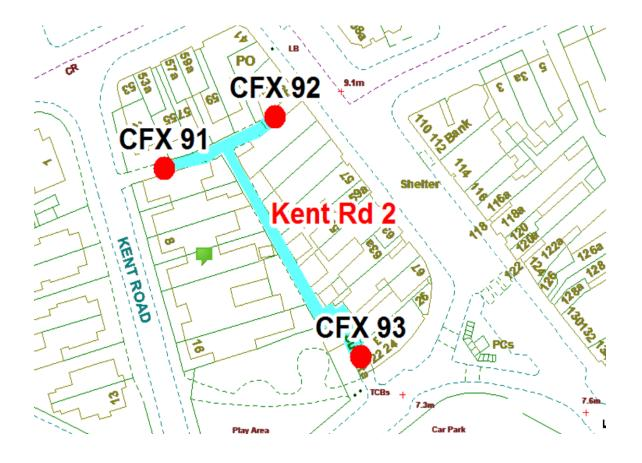
43-67 Central Drive

53-59 Chapel Street

22 Bethesda Road

Alternative routes for public access are via Kent Road, Central Drive, Chapel Street and Bethesda Road.

Following the consultation in December 2020 no comments or objections were received regarding the Alley Gate scheme known as Kent Road 2.



Kent Road 3 Scheme

Ward: Bloomfield

Scheme Name: Kent Road 3

Addresses contained within the PSPO:-

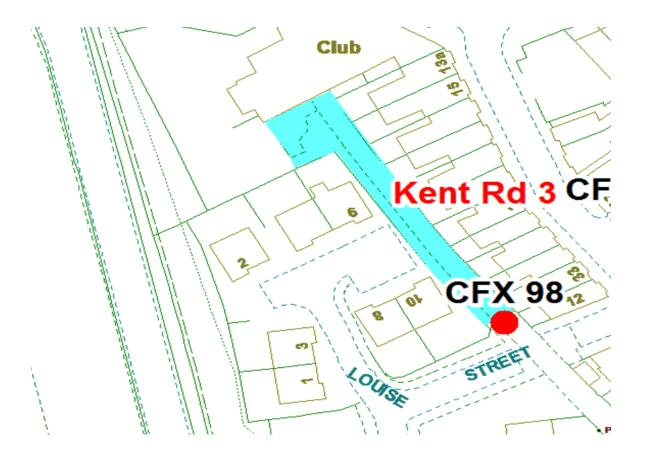
Club, Kent Road

13-33 Kent Road

6-12 Louise Street

There are no alternative routes for public access.

Following the consultation in December 2020 no comments or objections were received regarding the Alley Gate scheme known as Kent Road 3.



Kent Road Scheme

Ward: Bloomfield

Scheme Name: Kent Road

Addresses contained within the PSPO:-

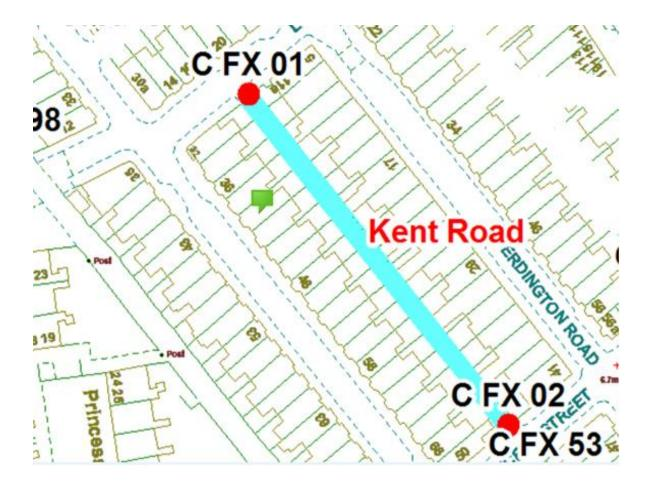
5-41 Erdington Road

32-68 Kent Road

50 Princess Street

Alternative routes for public access are via Erdington Road, Kent Road and Princess Street.

Following the consultation in December 2020 no comments or objections were received regarding the Alley Gate scheme known as Kent Road.



Livingstone Road 1 Scheme

Ward: Bloomfield

Scheme Name: Livingstone Road 1

Addresses contained within the PSPO:-

Loco Club, Rear of Ribble Road

33-41 Livingstone Road

Alternative routes for public access are via Livingstone Road and Ribble Road.

Following the consultation in December 2020 no comments or objections were received regarding the Alley Gate scheme known as Livingstone Road 1.



Lonsdale Road 2 Scheme

Ward: Bloomfield

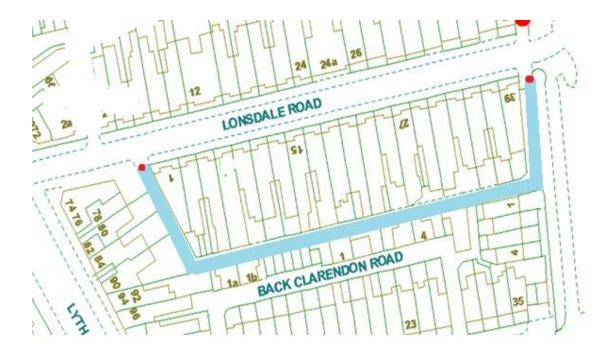
Scheme Name: Lonsdale Road 2

Addresses contained within the PSPO:-

1-39 Lonsdale Road

Alternative routes for public access are via Lonsdale Road and Back Clarendon Road.

Following the consultation in December 2020 no comments or objections were received regarding the Alley Gate scheme known as Lonsdale Road 2.



Lonsdale Road Scheme

Ward: Bloomfield

Scheme Name: Lonsdale Road

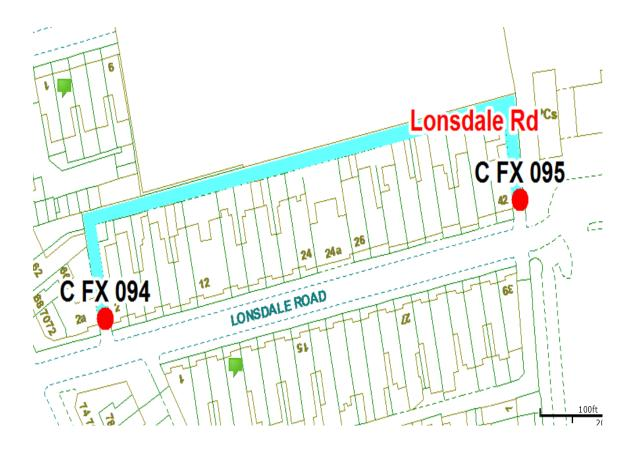
Addresses contained within the PSPO:-

2-42 Lonsdale Road

58-72 Lytham Road

Alternative routes for public access are via Lonsdale Road and Lytham Road.

Following the consultation in December 2020 no comments or objections were received regarding the Alley Gate scheme known as Lonsdale Road.



Louise Street Scheme

Ward: Bloomfield

Scheme Name: Louise Street

Addresses contained within the PSPO:-

97-145 Central Drive

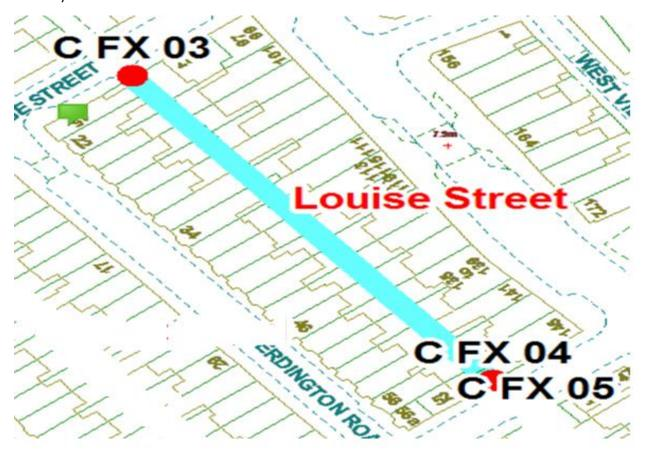
22-56 Erdington Road

15-17 Louise Street

52 Princess Street

Alternative routes for public access are via Central Drive, Erdington Road, Louise Street and Princess Street.

Following the consultation in December 2020 no comments or objections were received regarding the Alley Gate scheme known as Louise Street.



Lowrey Terrace 1 Scheme

Ward: Bloomfield

Scheme Name: Lowrey Terrace 1

Addresses contained within the PSPO:-

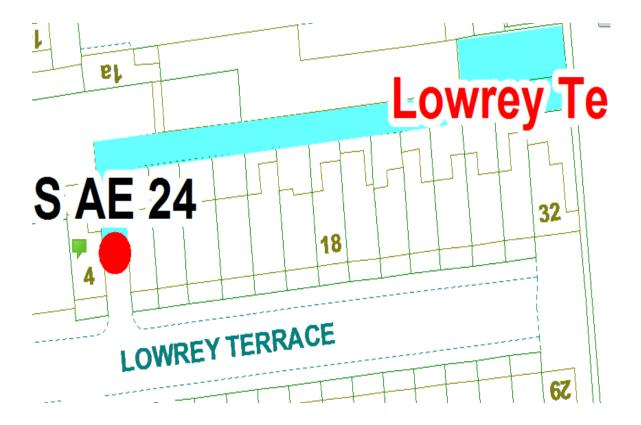
2-32 Lowrey Terrace

168-170 Lytham Road

Unit 4, Rear Lowrey Terrace

There are no alternative routes for public access.

Following the consultation in December 2020 no comments or objections were received regarding the Alley Gate scheme known as Lowrey Terrace 1.



Lowrey Terrace Scheme

Ward: Bloomfield

Scheme Name: Lowrey Terrace

Addresses contained within the PSPO:-

1 Elland Place

1-29 Lowrey Terrace

168-188 Lytham Road

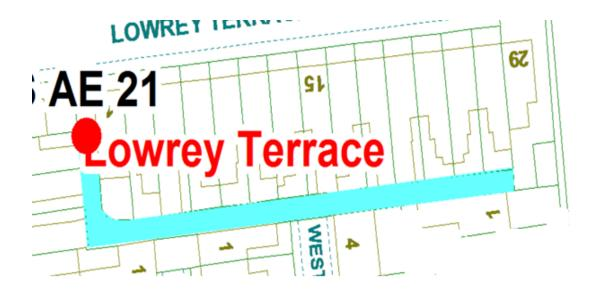
1-2 Ruskin Avenue

4 West View Avenue

Unit 4, Rear Lowrey Terrace

There are no alternative routes for public access.

Following the consultation in December 2020 no comments or objections were received regarding the Alley Gate scheme known as Lowrey Terrace.



Montrose Avenue Scheme

Ward: Bloomfield

Scheme Name: Montrose Avenue

Addresses contained within the PSPO:-

208-214 Central Drive

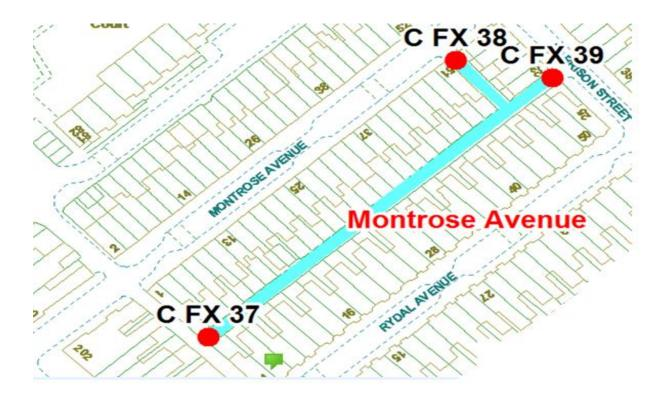
15-25 Harrison Street

1-51 Montrose Avenue

2-50 Rydal Avenue

Alternative routes for public access are via Central Drive, Harrison Street, Montrose Avenue and Rydal Avenue.

Following the consultation in December 2020 no comments or objections were received regarding the Alley Gate scheme known as Montrose Avenue.



Moon Avenue Scheme

Ward: Bloomfield

Scheme Name: Moon Avenue

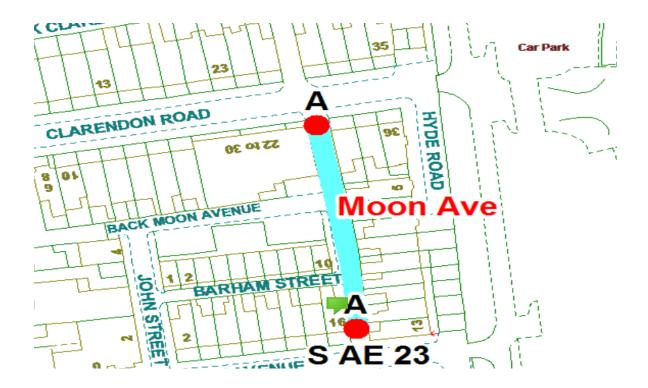
Addresses contained within the PSPO:-

16 Moon Avenue

5-13 Hyde Road

30-36 Clarendon Road

Following the consultation in December 2020 no comments or objections were received regarding the Alley Gate scheme known as Moon Avenue.



Nelson Road Scheme

Ward: Bloomfield

Scheme Name: Nelson Road

Addresses contained within the PSPO:-

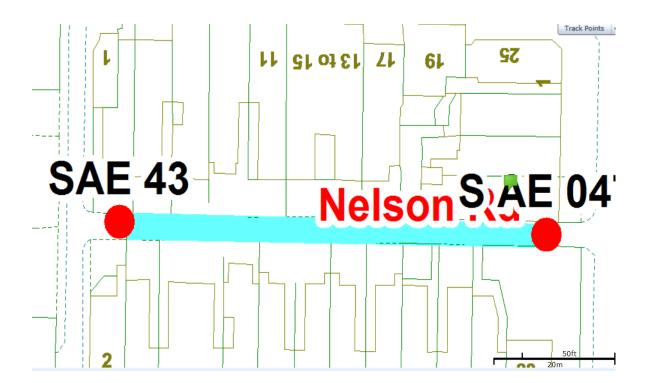
7-9 Nelson Road

6-28 Barton Avenue

3-19 Trafalgar Road

Alternative routes for public access are via Nelson Road, Barton Avenue and Trafalgar Road.

Following the consultation in December 2020 no comments or objections were received regarding the Alley Gate scheme known as Nelson Road.



Orme Street Scheme

Ward: Bloomfield

Scheme Name: Orme Street

Addresses contained within the PSPO:-

2-28 Jameson Street

1-31 Orme Street

57-59 Woolman Road

Alternative rotues for public access are via Jameson Street, Orme Street and Woolman Road.

Following the consultation in December 2020 no comments or objections were received regarding the Alley Gate scheme known as Orme Street.



Palatine Road 3 Scheme

Ward: Bloomfield

Scheme Name: Palatine Road 3

Addresses contained within the PSPO:-

3-13 Palatine Road

114-126 Central Drive

Alternative routes for public access are via Palatine Road and Central Drive.

Following the consultation in December 2020 no comments or objections were received regarding the Alley Gate scheme known as Palatine Road 3.



Princess Street Scheme

Ward: Bloomfield

Scheme Name: Princess Street

Addresses contained within the PSPO:-

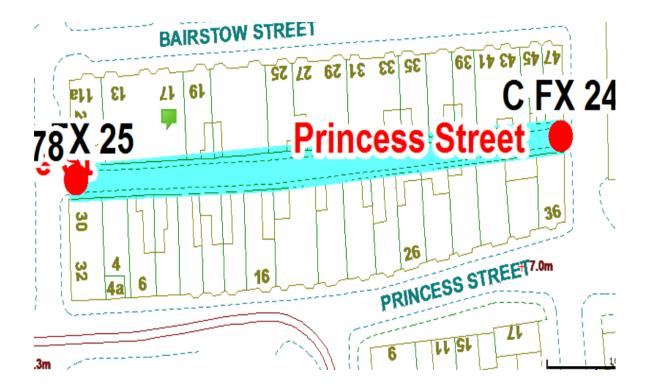
13-43 Bairstow Street

28-32 Dale Avenue

4-36 Princess Street

Alternative routes for public access are via Bairstow Street, Dale Avenue and Princess Avenue.

Following the consultation in December 2020 no comments or objections were received regarding the Alley Gate scheme known as Princess Street.



Ribble Road 1 Scheme

Ward: Bloomfield

Scheme Name: Ribble Road 1

Addresses contained within the PSPO:-

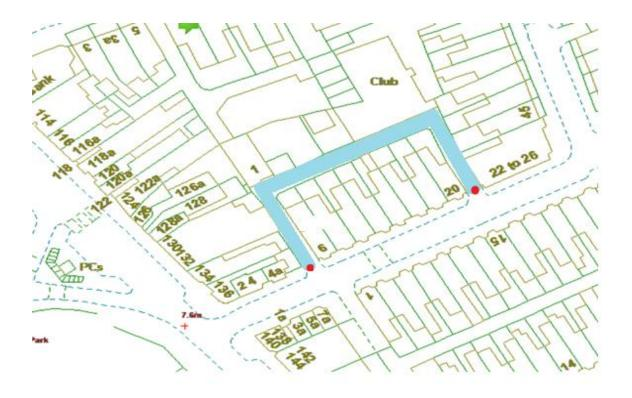
2-26 Ribble Road

130-136 Central Drive

41-45 Livingstone Road

Alternative routes for public access are via Ribble Road, Central Drive and Livingstone Road.

Following the consultation in December 2020 no comments or objections were received regarding the Alley Gate scheme known as Ribble Road 1.



Ribble Road Scheme

Ward: Bloomfield

Scheme Name: Ribble Road

Addresses contained within the PSPO:-

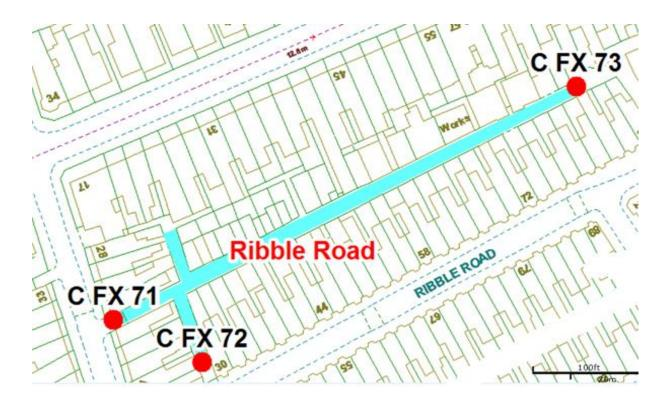
30-88 Ribble Road

21-71 Palatine Road

28-44 Livingstone Road

Alternative routes for public access are via Ribble Road, Palatine Road and Livingstone Road.

Following the consultation in December 2020 no comments or objections were received regarding the Alley Gate scheme known as Ribble Road.



Rydal Avenue Scheme

Ward: Bloomfield

Scheme Name: Rydal Avenue

Addresses contained within the PSPO:-

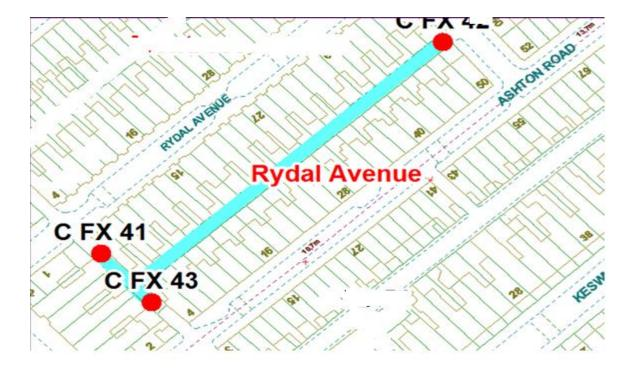
2-50 Ashton Road

2-12 Grasmere Road

3-49 Rydal Avenue

Alternative routes for public access are via Ashton Road, Grasmere Road and Rydal Avenue.

Following the consultation in December 2020 no comments or objections were received regarding the Alley Gate scheme known as Rydal Avenue.



Salthouse Avenue Scheme

Ward: Bloomfield

Scheme Name: Salthouse Avenue

Addresses contained within the PSPO:-

Hall, Salthouse Avenue

7-35 Salthouse Avenue

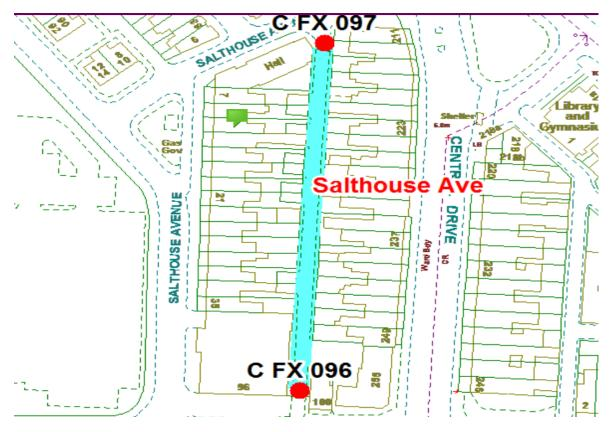
211-255 Central Drive

Carpet Shop, Rigby Road

100 Rigby Road

Alternative routes for public access are via Salthouse Avenue, Central Drive and Rigby Road.

Following the consultation in December 2020 no comments or objections were received regarding the Alley Gate scheme known as Salthouse Avenue.



Saville Road 1 Scheme

Ward: Bloomfield

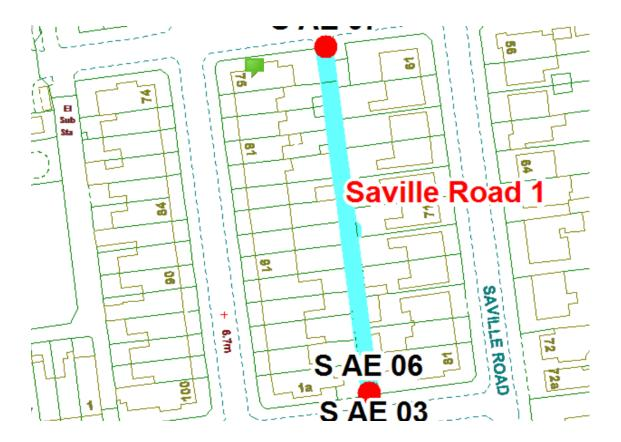
Scheme Name: Saville Road 1

Addresses contained within the PSPO:-

61-79 Saville Road

75-101 St Heliers Road

Following the consultation in December 2020 no comments or objections were received regarding the Alley Gate scheme known as Saville Road 1.



Saville Road 2 Scheme

Ward: Bloomfield

Scheme Name: Saville Road 2

Addresses contained within the PSPO:-

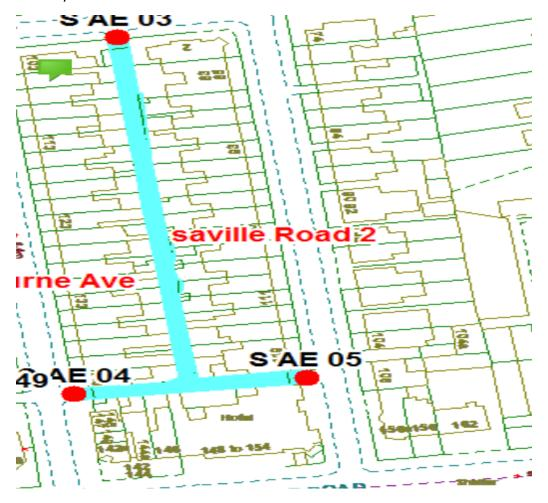
83-149 Saville Road

103-149 St Heliers Road

142-154 Waterloo Road

Alternative routes for public access are via Saville Road, St Heliers Road and Waterloo Road.

Following the consultation in December 2020 no comments or objections were received regarding the Alley Gate scheme known as Saville Road 2.



Saville Road 3 Scheme

Ward: Bloomfield

Scheme Name: Saville Road 3

Addresses contained within the PSPO:-

55-67 Bloomfield Road

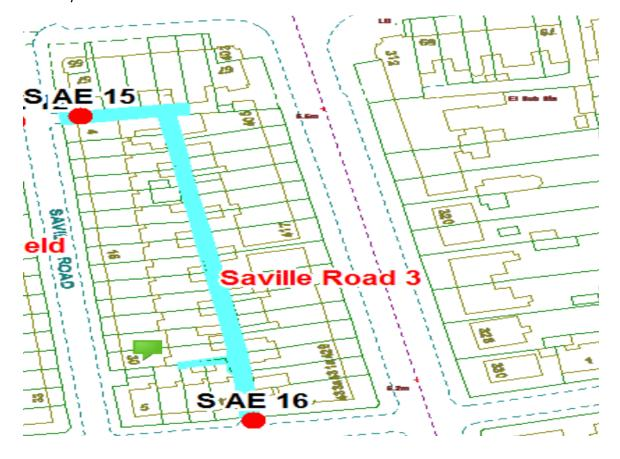
403-433 Central Drive

5-11 Maudland Road

2-30 Saville Road

Alternative routes for public access are via Bloomfield Road, Central Drive, Maudland Road and Saville Road,

Following the consultation in December 2020 no comments or objections were received regarding the Alley Gate scheme known as Saville Road 3.



Seymour Road Scheme

Ward: Bloomfield

Scheme Name: Seymour Road

Addresses contained within the PSPO:-

31-37 Bloomfield Road

2-46 Seymour Road

2-36 St Heliers Road

Alternative routes for public access are via Bloomfield Road, Seymour Road and St Heliers Road.

Following the consultation in December 2020 no comments or objections were received regarding the Alley Gate scheme known as Seymour Road.



St Bedes Avenue Scheme

Ward: Bloomfield

Scheme Name: St Bedes Avenue

Addresses contained within the PSPO:-

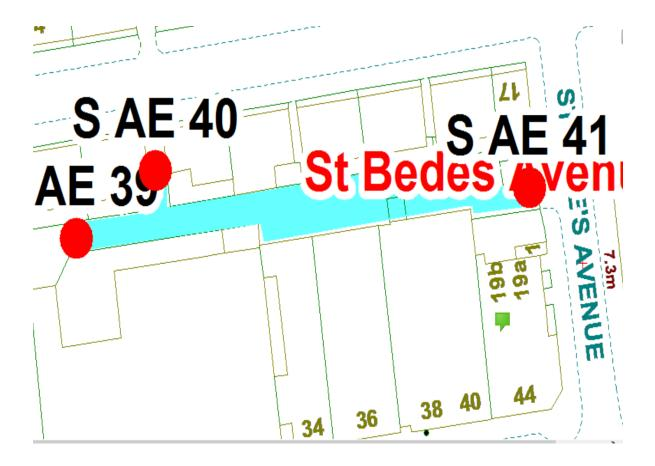
3-19 St Bedes Avenue

20-20 Waterloo Road

34-44 Waterloo Road

Alternative routes for public access are via St Bedes Avenue and Waterloo Road.

Following the consultation in December 2020 no comments or objections were received regarding the Alley Gate scheme known as St Bedes Avenue.



St Heliers Road 1 Scheme

Ward: Bloomfield

Scheme Name: St Heliers Road 1

Addresses contained within the PSPO:-

40-72 St Heliers Road

8 Baron Road

52-56 Seymour Road

Alternative routes for public access are via St Heliers Road, Baron Road and Seymour Road.

Following the consultation in December 2020 no comments or objections were received regarding the Alley Gate scheme known as St Heliers Road 1.



St Heliers Road Scheme

Ward: Bloomfield

Scheme Name: St Heliers Road

Addresses contained within the PSPO:-

6 Baron Road

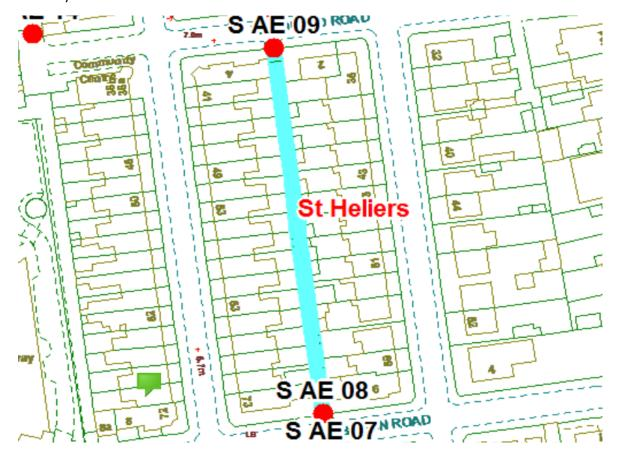
2-4 Maudland Road

35-59 Saville Road

41-73 St Heliers Road

Alternative routes for public access are via Baron Road, Maudland Road, Saville Road and St Heliers Road.

Following the consultation in December 2020 no comments or objections were received regarding the Alley Gate scheme known as St Heliers Road.



Sutton Place Scheme

Ward: Bloomfield

Scheme Name: Sutton Place

Addresses contained within the PSPO:-

2-38 Sutton Place

1-39 Woolman Road

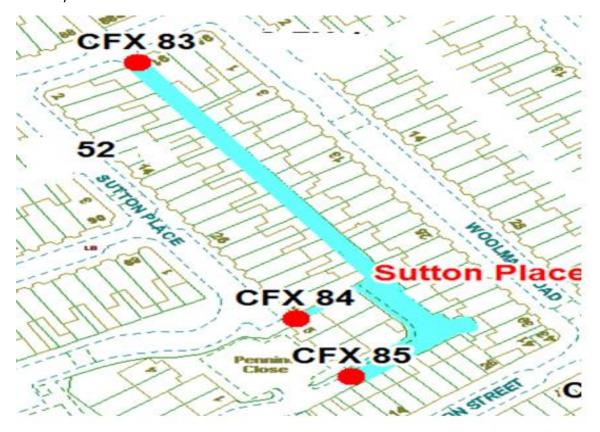
14-26 Anderson Street

5-7 Pennine Close

91-93 Ribble Road

Alternative routes for public access are via Sutton Place, Anderson Street, Ribble Road and Woolman Road.

Following the consultation in December 2020 no comments or objections were received regarding the Alley Gate scheme known as Sutton Place.



Trafalgar Road Scheme

Ward: Bloomfield

Scheme Name: Trafalgar Road

Addresses contained within the PSPO:-

2-18 Trafalgar Road

47-57 Lytham Road

There are no alternative routes for public access.

Following the consultation in December 2020 no comments or objections were received regarding the Alley Gate scheme known as Trafalgar Road.



Tyldesley Road 2 Scheme

Ward: Bloomfield

Scheme Name: Tyldesley Road 2

Addresses contained within the PSPO:-

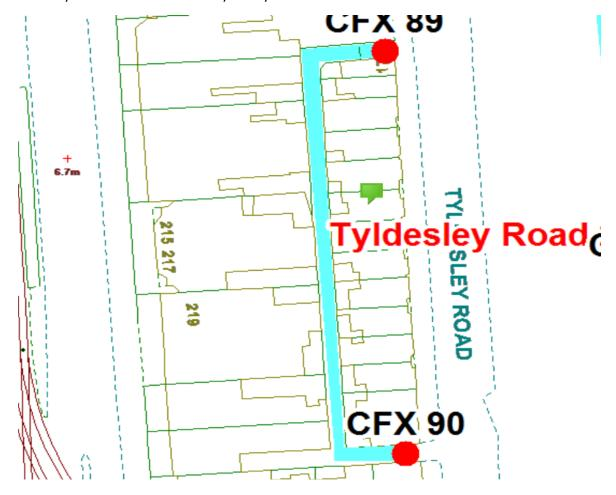
23-43 Tyldesley Road

4-6 Rigby Road

207-229 Promenade

Alternative routes for public access are via Tyldesley Road, Rigby Road and Promenade.

Following the consultation in December 2020 no comments or objections were received regarding the Alley Gate scheme known as Tyldesley Road 2.



Ward Street Scheme

Ward: Bloomfield

Scheme Name: Ward Street

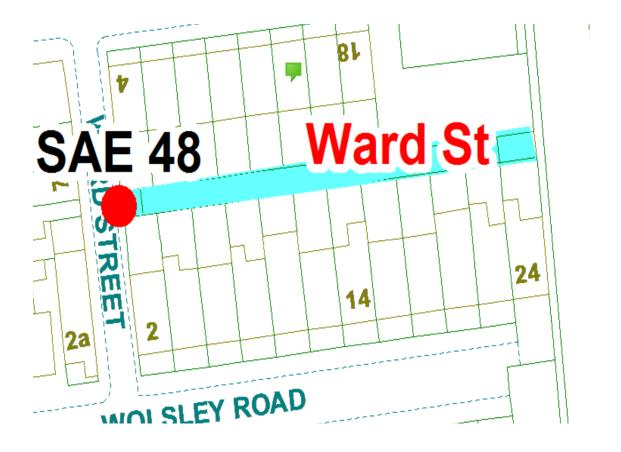
Addresses contained within the PSPO:-

2-24 Wolsley Road

4-18 Castlegate

There are no alternative routes for public access.

Following the consultation in December 2020 no comments or objections were received regarding the Alley Gate scheme known as Ward Street.



West View Avenue Scheme

Ward: Bloomfield

Scheme Name: West View Avenue

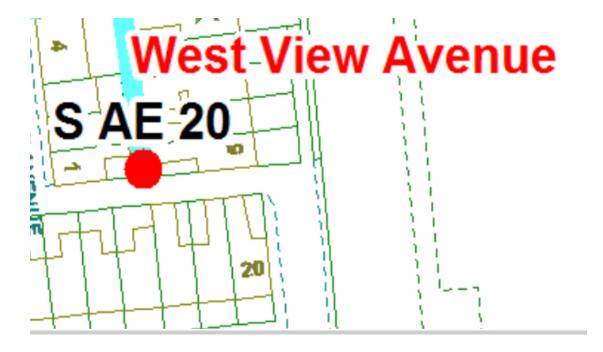
Addresses contained within the PSPO:-

1-4 West View Avenue

1-5 Elland Place

There are no alternative routes for public access.

Following the consultation in December 2020 no comments or objections were received regarding the Alley Gate scheme known as West View Avenue.



Westbourne Avenue Scheme

Ward: Bloomfield

Scheme Name: Westbourne Avenue

Addresses contained within the PSPO:-

102-142 St Heliers Road

2-21 Westbourne Avenue

130-140 Waterloo Road

Alternative routes for public access are via St Heliers Road, Westbourne Road and Waterloo Road.

Following the consultation in December 2020 no comments or objections were received regarding the Alley Gate scheme known as Westbourne Avenue.



Woodfield Road 1 Scheme

Ward: Bloomfield

Scheme Name: Woodfield Road 1

Addresses contained within the PSPO:-

32-44 Woodfield Road

1-3 Woodfield Avenue

There are no alternative routes for public access.

Following the consultation in December 2020 no comments or objections were received regarding the Alley Gate scheme known as Woodfield Road 1.



Woodfield Road Scheme

Ward: Bloomfield

Scheme Name: Woodfield Road

Addresses contained within the PSPO:-

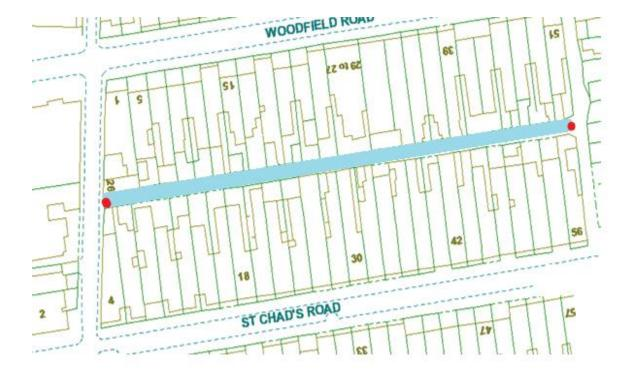
1-51 Woodfield Road

2-56 St Chads Road

26-30 Bolton Street

Alternative routes for public access are via Woodfield Road, St Chads Road and Bolton Street.

Following the consultation in December 2020 no comments or objections were received regarding the Alley Gate scheme known as Woodfield Road.



Woodfield Road 2 Scheme

Ward: Bloomfield

Scheme Name: Woodfield Road 2

Addresses contained within the PSPO:-

2-26 Woodfield Road

1-19 Wellington Road

Alternative routes for public access are via Woodfield Road, Wellington Road and Bolton Street.

Following the consultation in December 2020 no comments or objections were received regarding the Alley Gate scheme known as Woodfield Road 2.



Woodfield Road Scheme

Ward: Bloomfield

Scheme Name: Woodfield Road

Addresses contained within the PSPO:-


1-51 Woodfield Road

2-56 St Chads Road

26-30 Bolton Street

Alternative routes for public access are via Woodfield Road, St Chads Road and Bolton Street.

Following the consultation in December 2020 no comments or objections were received regarding the Alley Gate scheme known as Woodfield Road.



York Street Scheme

Ward: Bloomfield

Scheme Name: York Street

Addresses contained within the PSPO:-

16-26 York Street

There are no alternative routes for public access.

Following the consultation in December 2020 no comments or objections were received regarding the Alley Gate scheme known as York Street.

